NAVIGATION FUNDING

Inland Waterways Users Board Meeting No. 102

Ms. Tiffany Burroughs Navigation Chief USACE Headquarters 11 April 2024

"The views, opinions and findings contained in this report are those of the authors(s) and should not be construed as an official Department of the Army position, policy or decision, unless so designated by other official documentation."





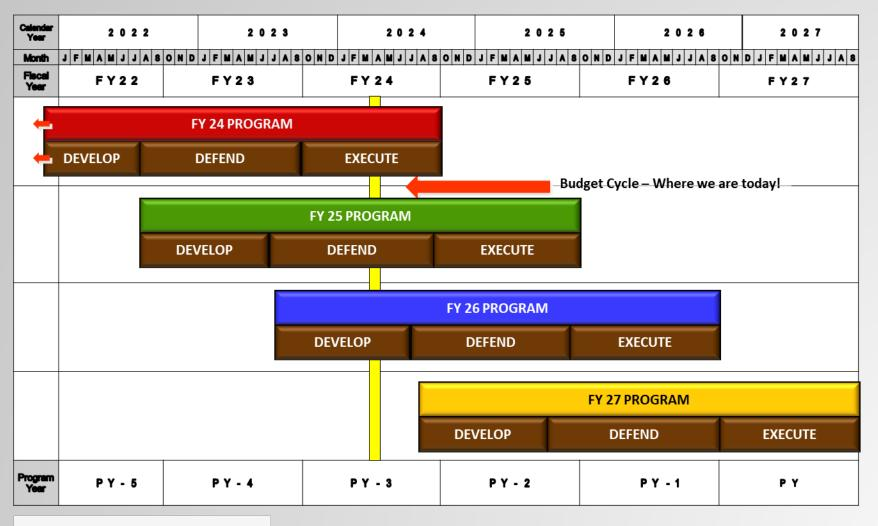
US Army Corps of Engineers_®









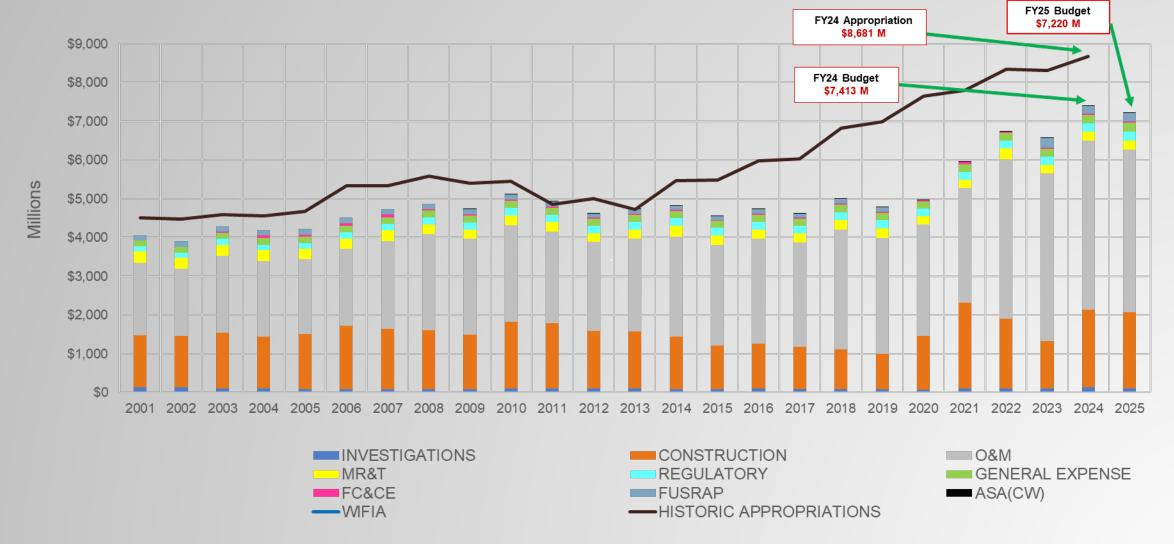


NOTE: PY = CFY + 2

CIVIL WORKS INVESTMENT TRENDS

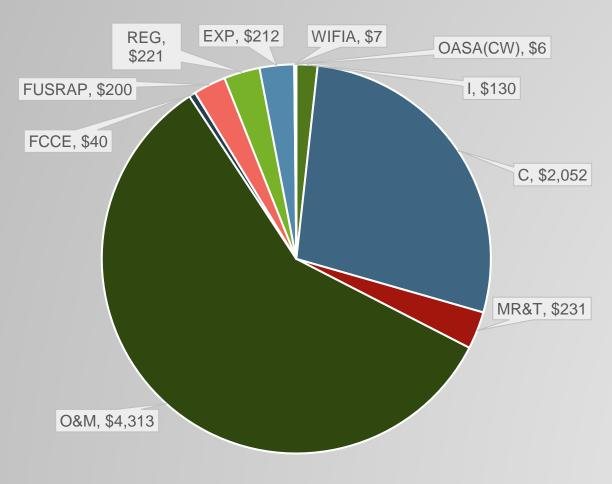


(EXCLUDES SUPPLEMENTAL FUNDING)

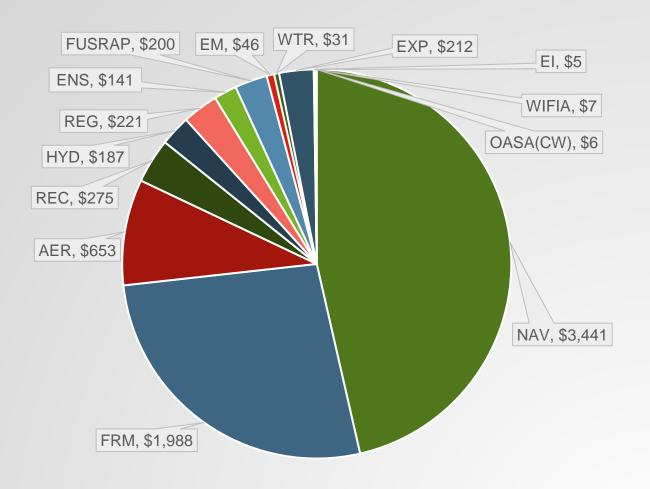


FY24 CIVIL WORKS PROGRAM SUMMARY





FY2024 Budget By Account (\$ Millions)



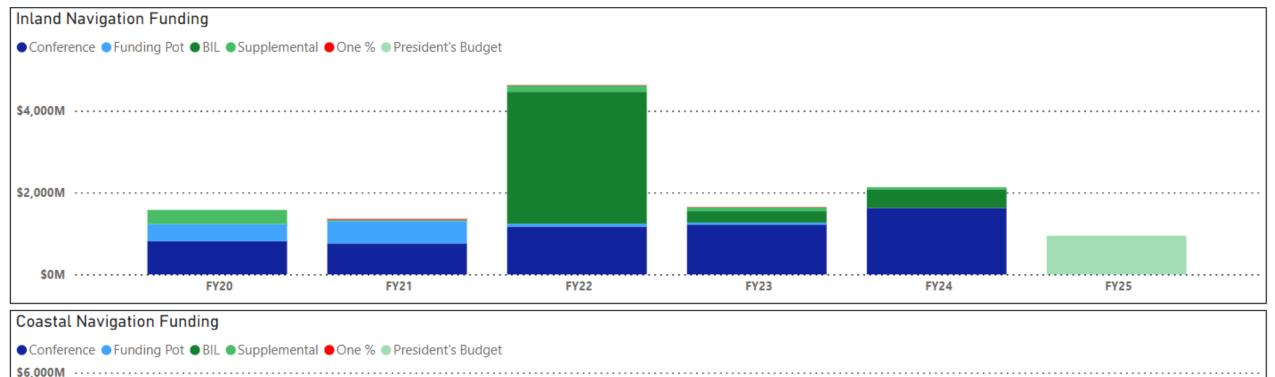
FY2024 Budget
By Business Line/Funding Category
(\$ Millions)

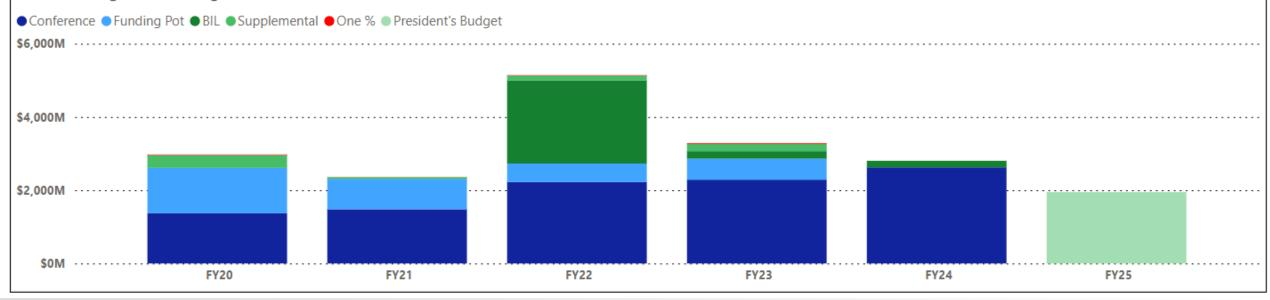


Inland and Coastal Funding Trends

MSC District
All
All

Does not include Remaining Items





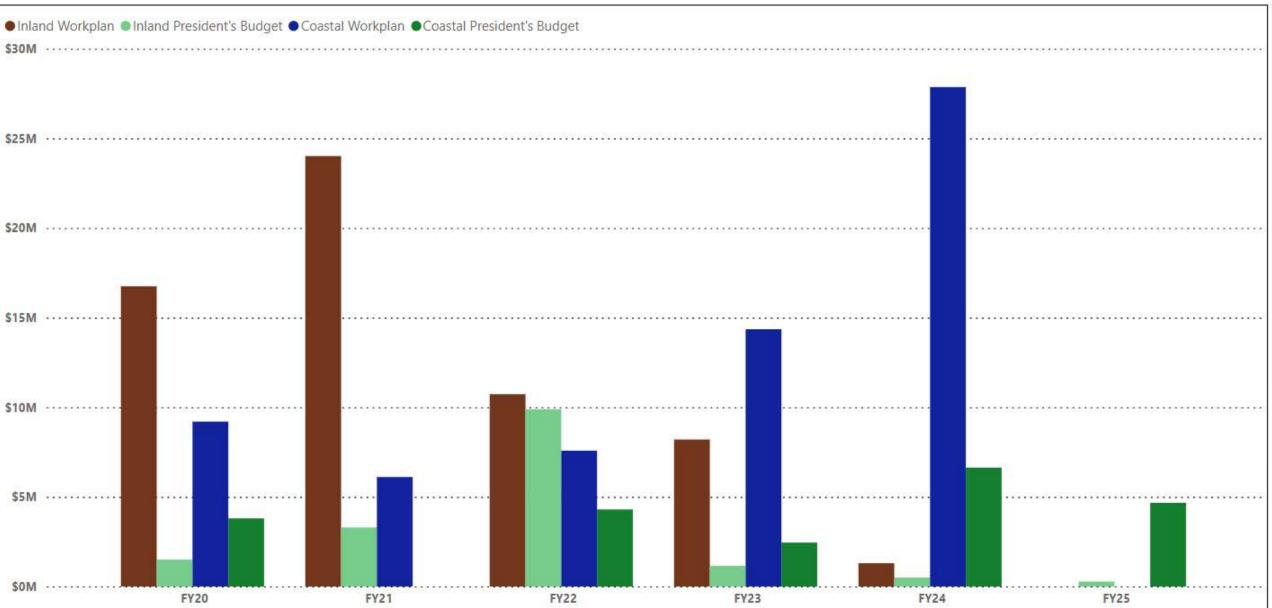


Navigation Investigations Funding Trends

MSC District
All
All

Does not include Remaining Items, BIL, Supplemental, or One Percent

Note: FY24 work plan amount currently only includes amount from conference



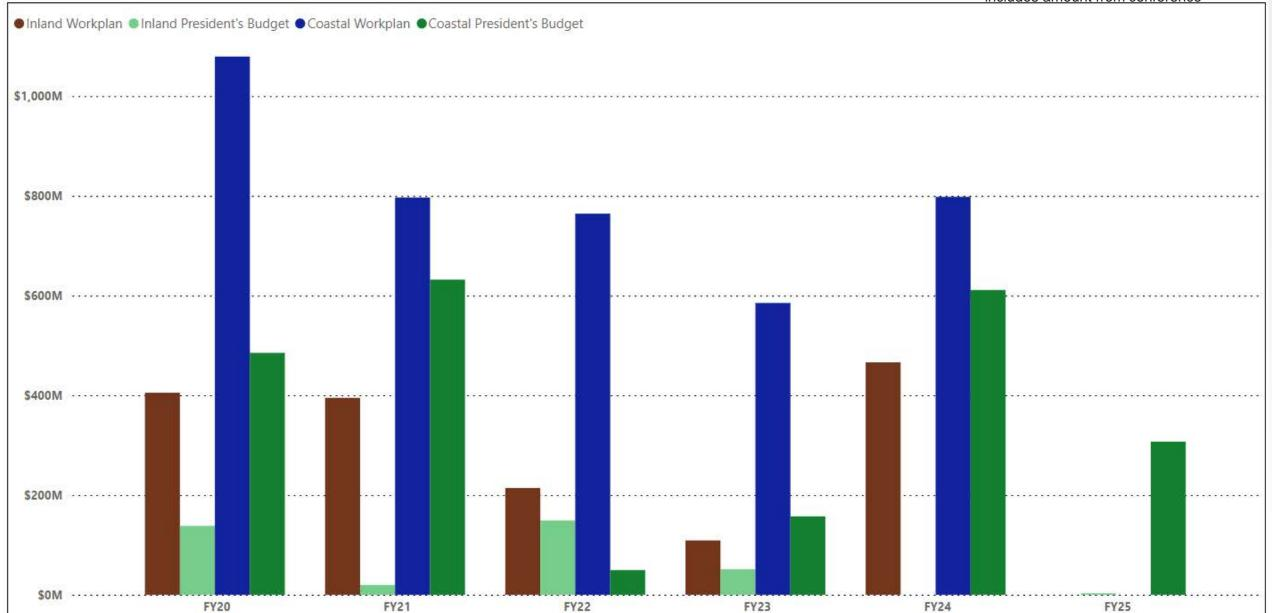


Navigation Construction Funding Trends

Does not include Remaining Items, BIL, Supplemental, or One Percent

MSC District
All V All V

Note: FY24 work plan amount currently only includes amount from conference



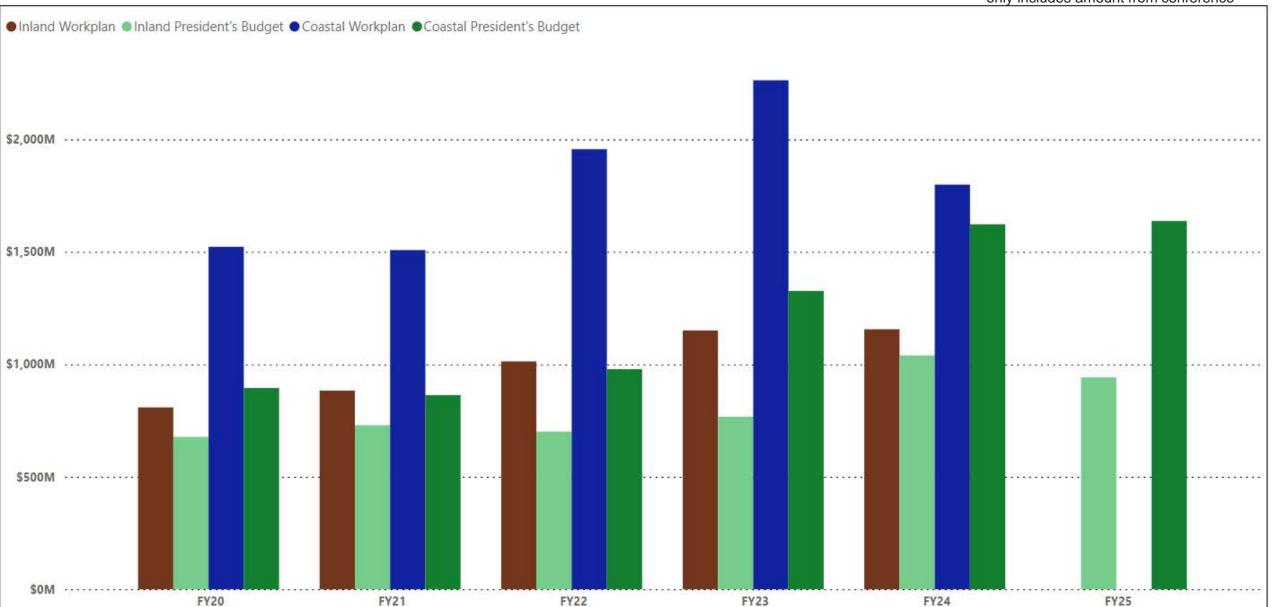


Navigation O&M Funding Trends

MSC District

Does not include Remaining Items, BIL, Supplemental, or One Percent

Note: FY24 work plan amount currently only includes amount from conference

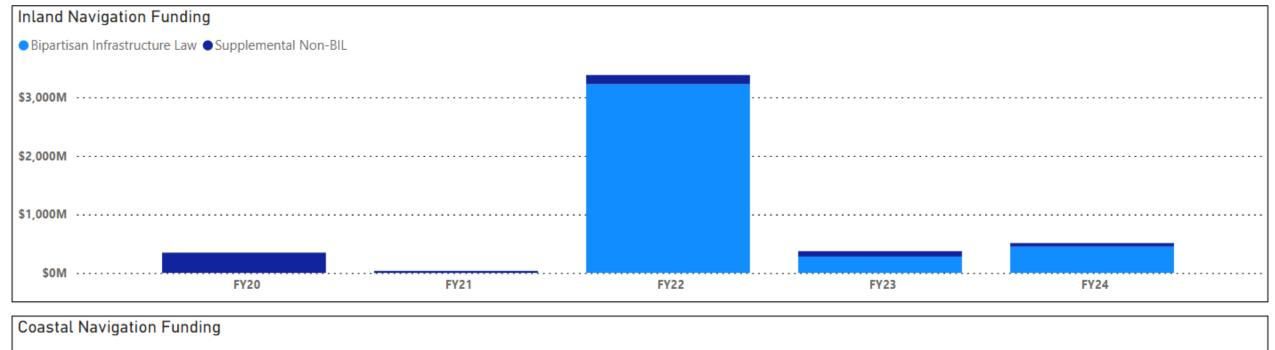


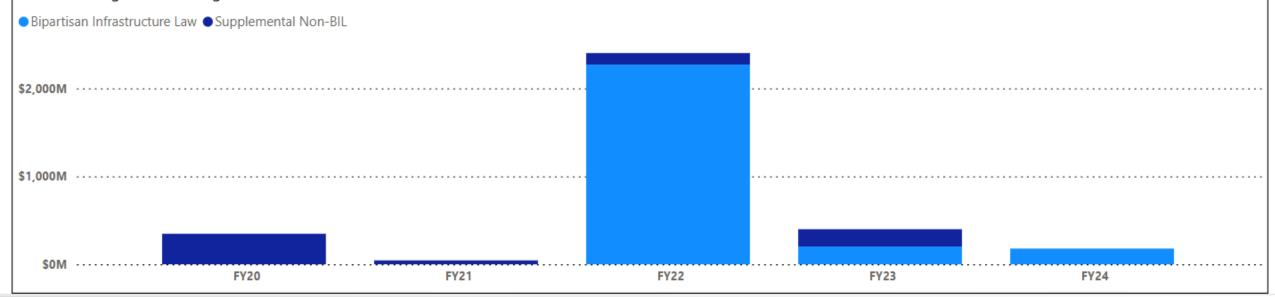


Inland and Coastal Supplemental Funding Trends

MSC District
All
All

Does not include Remaining Items or One Percent







FISCAL YEAR 2024 BIPARTISAN INFRASTRUCTURE LAW (BIL) COASTAL O&M HIGHLIGHTS



- Agana Small Boat Harbor, GU
- Atchafalaya River and Bayous Chene, Bouef, and Black, LA
- Barnegat Inlet, NJ
- Big Suamico River, WI
- Black Rock Channel and Tonawanda Harbor, NY
- Cape Cod Canal, MA
- Chatham (Stage) Harbor, MA
- Cold Springs Inlet, NJ
- Cooper River, Charleston Harbor, SC
- Cuttyhunk Harbor, MA
- Delaware River, Philadelphia to the Sea, NJ, PA & DE
- Greenwich Harbor, CT
- Haleiwa Small Boat Harbor, Oahu, HI
- Houston Ship Channel, TX
- Hudson River, NY
- Jacksonville Harbor, FL
- Lake Washington Ship Canal, WA
- Lexington Harbor, MI
- Lynnhaven Inlet, VA
- New Jersey Intracoastal Waterway, NJ
- New York Harbor, NY

- Newport Bay Harbor, CA
- Patchogue River, CT
- Portsmouth Harbor and Piscatagua River, NH
- Salem Harbor, MA
- Salem River, NJ
- San Francisco Bay Long Term Monitoring Strategy, CA
- Savannah Harbor, GA
- Scarborough River, ME
- St. Paul Harbor, AK
- Washington Harbor, DC
- Wilmington Harbor, NC



FISCAL YEAR 2024 BIPARTISAN INFRASTRUCTURE LAW (BIL) INLAND O&M HIGHLIGHTS



- Apalachicola, Chattahoochee and Flint Rivers, GA, AL, & FL
- Atlantic Intracoastal Waterway, NC
- Black Warrior and Tombigbee Rivers, AL
- Green and Barren Rivers, KY
- Ice Harbor Lock and Dam, WA
- Illinois Waterway (MVR Portion), IL & IN
- J. Bennett Johnston Waterway, LA
- Jim Woodruff Lock and Dam, Lake Seminole, FL, AL, & GA
- Kaskaskia River Navigation, IL
- Little Goose Lock and Dam, WA
- Lower Granite Lock and Dam, WA
- Lower Monumental Lock and Dam, WA
- McClellan Kerr Arkansas River Navigation System, AR
- McClellan Kerr Arkansas River Navigation System, OK
- Mississippi River Between Missouri River and Minneapolis (MVP), IL
- Mississippi River Between Missouri River and Minneapolis (MVR), IL
- Mississippi River Between Missouri River and Minneapolis (MVS), IL
- Mississippi River Between the Ohio and Missouri Rivers (Regulating Works), MO & IL
- Ouachita and Black Rivers, AR & LA
- Ohio River Locks and Dams, KY, IL, IN, & OH
- Ohio River Locks and Dams, PA, OH, & WV
- Ohio River Locks and Dams, WV, KY, & OH
- Tennessee Tombigbee Waterways, AL & MS
- Walter F. George Lock and Dam, AL & GA

FISCAL YEAR 2024 CONGRESSIONALLY DIRECTED

SPENDING



Coastal Highlights

Investigations: \$18.33M

Gulfport Harbor Improvements, GA

Tacoma Harbor, WA

Auke Bay Navigation Improvements, AK

St George Harbor Improvements, AK

Houma Navigation Canal Deepening, LA

Baltimore Harbor & Channels, MD

Wilmington Harbor 403 Navigation, NC

Christiansted Harbor, USVI

NY&NJ Harbor Deepening Channel Improvements

Construction: \$36.78M

Sault Sainte Marie (New Soo Lock), MI

Manatee Harbor, FL

Brunswick Harbor Modifications, GA

O&M: \$161.74M

\$125.03M in dredging

Inland Highlights

Investigations: \$1.3M

Bayou Sorrel Lock, LA

JBJ 12-ft Channel Feasibility Study, LA

Construction: \$462.97M

Chickamauga Lock, Tennessee River, TN

Locks And Dams 2, 3 And 4, Monongahela River, PA

Upper Miss River - Illinois WW System, II, IA, MN, MO & WI

Red River Emergency Bank Protection, AR & LA

McClellan-Kerr Arkansas River Navigation System, Three Rivers, AR

O&M: \$124.18M

\$28M in major maintenance

\$53.37M in critical non-reoccurring maintenance/repairs

\$14.86M in dredging



FISCAL YEAR 2025 PRESIDENT'S BUDGET **INVESTIGATIONS HIGHLIGHTS**



Inland

- Lower Missouri River Basin, MO, KS & IA (FS)
- Mississippi River Between Missouri River and Minneapolis (MVP Portion), MN (DMMP)

Coastal

- Little Narragansett Bay, RI (FS)
- Homer Harbor Modification, AK (FS)
- Sandusky Harbor, OH (DMMP)
- Ashtabula Harbor, OH (DMMP)
- Conneaut Harbor, OH (DMMP)
- Cleveland Harbor, OH (DMMP)
- Huron Harbor, OH (DMMP)
- Monroe Harbor, MI (DMMP)
- Duluth Superior Harbor, MN & WI (DMMP)
- Columbia And Lower Willamette Rivers Below Vancouver, WA & Portland, OR (DMMP)
- Fairport Harbor, OH (DMMP)
- Ontonagon Harbor, MI (DMMP)
- Muskegon Harbor, MI (DMMP)
- Ludington Harbor, MI (DMMP)

- Wicomico River, MD (DMMP)
- St. Clair River, MI (DMMP)
- Manistee Harbor, MI (DMMP)
- Oconto Harbor, WI (DMMP)
- Channels In Lake St. Clair, MI (DMMP)



FISCAL YEAR 2025 PRESIDENT'S BUDGET CONSTRUCTION HIGHLIGHTS



<u>Inland</u>

Channel Improvement, Dikes, AR, IL, KY, LA, MS, MO & TN

Coastal

- Sault Sainte Marie (New Soo Lock), MI
- Calcasieu River and Pass, LA (DMPF)
- Nome Harbor, AK



FISCAL YEAR 2025 PRESIDENT'S BUDGET O&M HIGHLIGHTS

Inland

- Major Maintenance \$31.5M
- O&M: \$371.3M
- Dredging \$163.5M

Coastal

- Major Maintenance \$32.6M
- O&M: \$177.6M
- Dredging \$1,159.3M

STATUS OF FY 2024 WORK PLAN STATUS



FY24 Work Plan Funding Pots (Allocations TBD)

- Navigation Maintenance: \$42M
- Deep Draft Harbor and Channel: \$600.456M
- Donor & Energy Transfer Ports: \$58M
- Inland Waterways: \$14M
- Small, Remote, or Subsistence Navigation: \$178M
- Navigation (Construction): \$70M
- Dredging (MR&T): \$10M



Listen to learn more about our programs and projects!



A podcast that goes behind castle doors to have real conversations with real people about solving the nation's toughest challenges.

https://www.dvidshub.net/podcast/443/inside-the-castle

Episodes of Interest:

- Spotlight on the Water Resources Development Act
- Interview with Assistant Secretary of the Army for Civil Works
- Environmental Infrastructure
- USACE Budget Process
- Interview with Chief of Engineers
- USACE Supplemental Program Overview
- Inland Navigation Design Center
- Aging Infrastructure
- Overview of USACE Operations Division